FORM A – AREA

NRDIS 3/22/1973

MASSACHUSETTS HISTORICAL COMMISSION MASSACHUSETTS ARCHIVES BUILDING 220 Morrissey Boulevard Boston, Massachusetts 02125

Photograph

Locus Map



Garrison House, CLM.100. May 2016.

Assessor's Sheets USGS Quad Area Letter Form Numbers in Area

Н

107/405/5	Westford	1

Town/City: Chelmsford

Place (neighborhood or village): South Chelmsford

Name of Area:	Old Chelmsford Garrison House
---------------	-------------------------------

Present Use: museum/education

Construction Dates or Period: 17th – early 20th c.

Overall Condition: Good

Major Intrusions and Alterations: buildings moved to site

Acreage: 8.05 A

Recorded by:Jennifer Burden, Gray & Pape, Inc.Organization:Chelmsford Historical CommissionDate (month/year):June 2016



see continuation sheet

Follow Massachusetts Historical Commission Survey Manual instructions for completing this form.

MASSACHUSETTS HISTORICAL COMMISSION

220 MORRISSEY BOULEVARD, BOSTON, MASSACHUSETTS 02125

CHELMSFORD	OLD GARRISON HOUSE

Area Letter Form Nos.

Н

11, 100, 337-341, 972

Recommended for listing in the National Register of Historic Places. *If checked, you must attach a completed National Register Criteria Statement form.*

Use as much space as necessary to complete the following entries, allowing text to flow onto additional continuation sheets.

ARCHITECTURAL DESCRIPTION

Describe architectural, structural and landscape features and evaluate in terms of other areas within the community.

The "Old Chelmsford" Garrison House is situated on eight acres on the east side of Garrison Road, south of its intersection with Littleton Road. The complex includes nine buildings, one structure, and auxiliary buildings, many of which were moved to the site in order to ensure their preservation. Each of the primary buildings is further described on individual survey forms:

- Hill Jock House CLM.11
- Garrison House CLM. 100
- Blacksmith Shop CLM.337
- Craft House CLM.338
- Fiske Barn CLM.339
- Garrison House Barn CLM.340
- Summer Kitchen CLM.341
- Flag pole CLM.972

HISTORICAL NARRATIVE

Explain historical development of the area. Discuss how this relates to the historical development of the community.

The Old Chelmsford Garrison House Association was chartered in 1959 and incorporated in 1961 with the goal to save the Garrison House from potential demolition. The Association assumed ownership and responsibility first for the buildings on the 1.4-acre lot donated by the Lahue Corporation in 1959. At this date the property included four buildings: the Garrison House, its adjacent barn, the McCormick Craft Center building, and the Bartlett Educational Building. In 1973 the buildings on the lot were listed in the National Register of Historic Places. The Bartlett Educational Building, an example of a Hodgson portal house from the twentieth century that was moved to the site in 1969, is no longer part of the property.

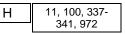
In 1969 the Association began its educational program, "A Day in the Life of a Colonial Child," which attended by secondgrade students in Chelmsford and other nearby school districts. The program provides the students a tour of the Garrison House, barn, and Blacksmith Shop as well as gives each student the opportunity to get hands-on experience in the Craft House with churning butter, quilting, and candle dipping. The successful program continues currently and countless longtime community members have fond memories of their "day" as a Colonial-era child.

The 1.4-acre property has grown to include approximately 8 acres that has extended north towards Littleton Road. The Association has also added buildings to the site, including the Byam Blacksmith Shop in 1977 that was moved from 11 Maple Avenue, Hill Jock House in 2004, Fiske Barn was rebuilt on site in 2005, Louden House arrived in 2005 and rebuilt in 2012, and the former Town Common flagpole in 2013.

MASSACHUSETTS HISTORICAL COMMISSION 220 Morrissey Boulevard, Boston, Massachusetts 02125

Area Letter Form Nos.

CHELMSFORD



OLD GARRISON HOUSE


BIBLIOGRAPHY and/or REFERENCES

The "Old Chelmsford" Garrison House Association. <u>http://www.garrisonhouse.org/</u> Letter to members 2016 May 2016 site visit and interview with Deb Taverna and Linda Prescott

CHELMSFORD OLD GARRISON HOUSE

MASSACHUSETTS HISTORICAL COMMISSION 220 Morrissey Boulevard, Boston, Massachusetts 02125

Area Letter Form Nos.



National Register of Historic Places Criteria Statement Form

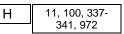
Check all that apply: Eligible **only** in a historic district Individually eligible Contributing to a potential historic district Potential historic district Criteria: \square Α В \mathbb{N} С D $\square C \square D$ Criteria Considerations: A \square B Ε F G

The Garrison House, barn, and McCormick Craft House were listed in the NRHP in 1973; however, the property has expanded since that date. The 8-acre property may be considered for a historic district expansion to include the additional land and buildings. While the newer buildings were relocated to the site, some are historically significant individually, and therefore, their lack of locational historic integrity do not detract from their overall significance. The property is also locally significant for its association with the early preservation efforts of Chelmsford.

CHELMSFORD O

OLD GARRISON HOUSE

Area Letter Form Nos.



MASSACHUSETTS HISTORICAL COMMISSION 220 Morrissey Boulevard, Boston, Massachusetts 02125



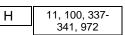
Hill Jock House, CLM.11 and Fiske Barn, CLM.339, facing northeast. May 2016.



Garrison House Barn, CLM.340, facing north. May 2016.

MASSACHUSETTS HISTORICAL COMMISSION 220 Morrissey Boulevard, Boston, Massachusetts 02125

Area Letter Form Nos.





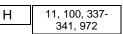
Craft House, CLM.338, facing northeast. May 2016.



Byam Blacksmith Shop, CLM.337, facing west. May 2016.

MASSACHUSETTS HISTORICAL COMMISSION 220 Morrissey Boulevard, Boston, Massachusetts 02125 Area Letter Form Nos.

CHELMSFORD



OLD GARRISON HOUSE



Summer kitchen, CLM.341, facing northwest. May 2016.



Flag pole, CLM.972, facing north. May 2016.